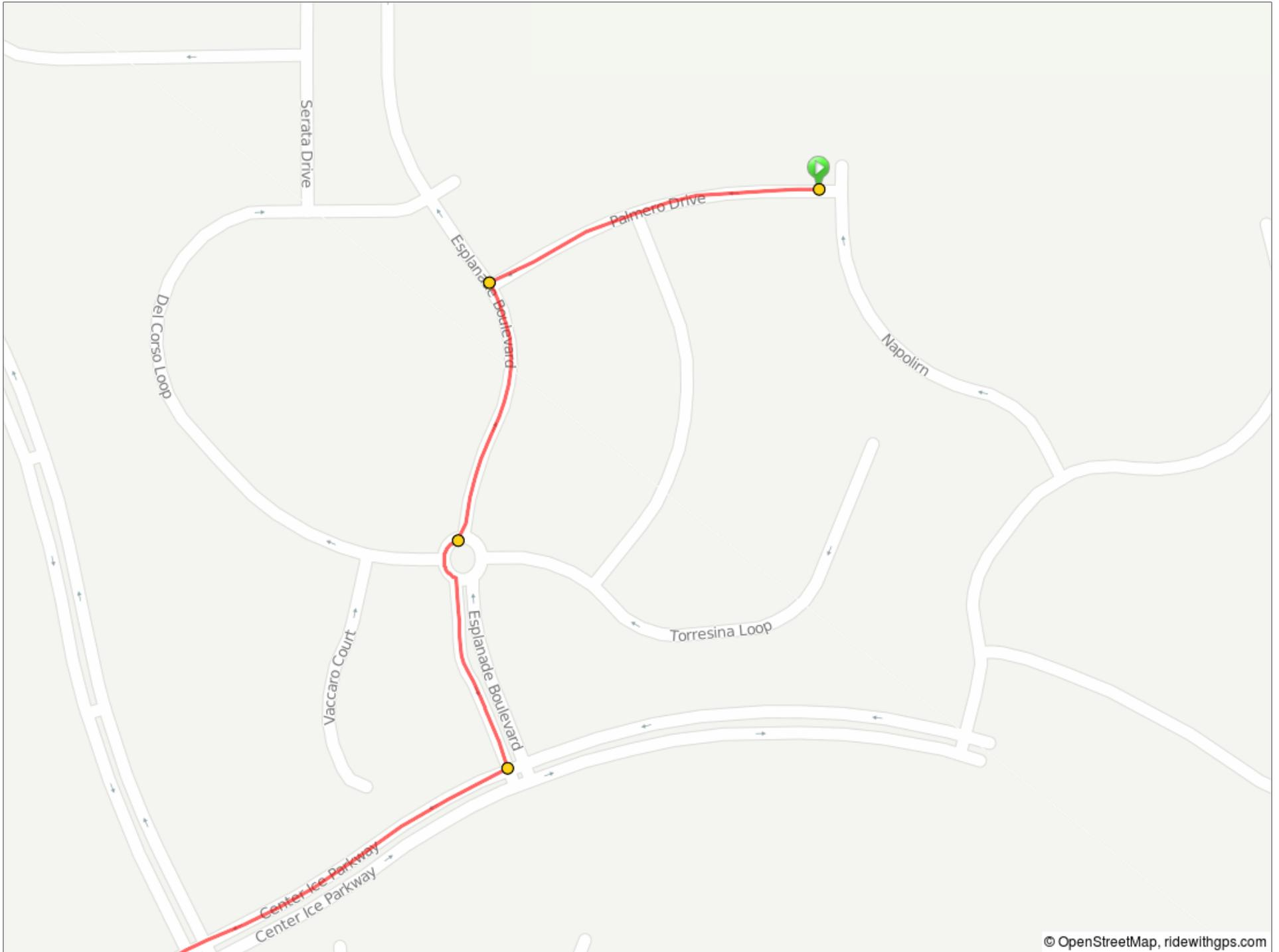


Day1-StA

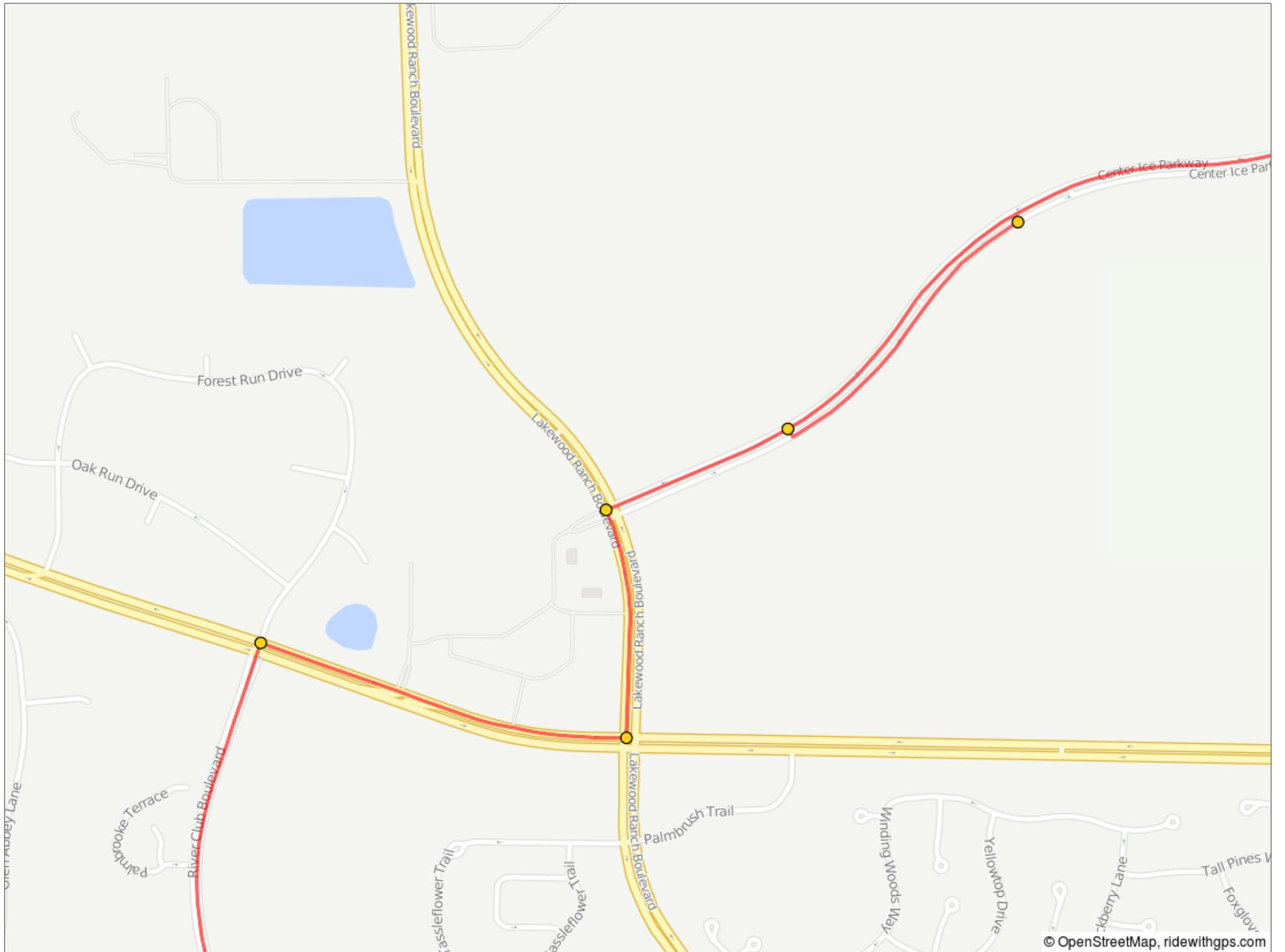
0.0	0.0	🚩	0.2	Start of route
0.2	0.2	←	0.2	L onto Esplanade Blvd
0.4	0.2	↑	0.1	At the traffic circle, continue straight to stay on Esplanade Blvd
0.5	0.1	→	1.0	R onto Rangeland Pkwy

0.5 miles. +1/-7 feet



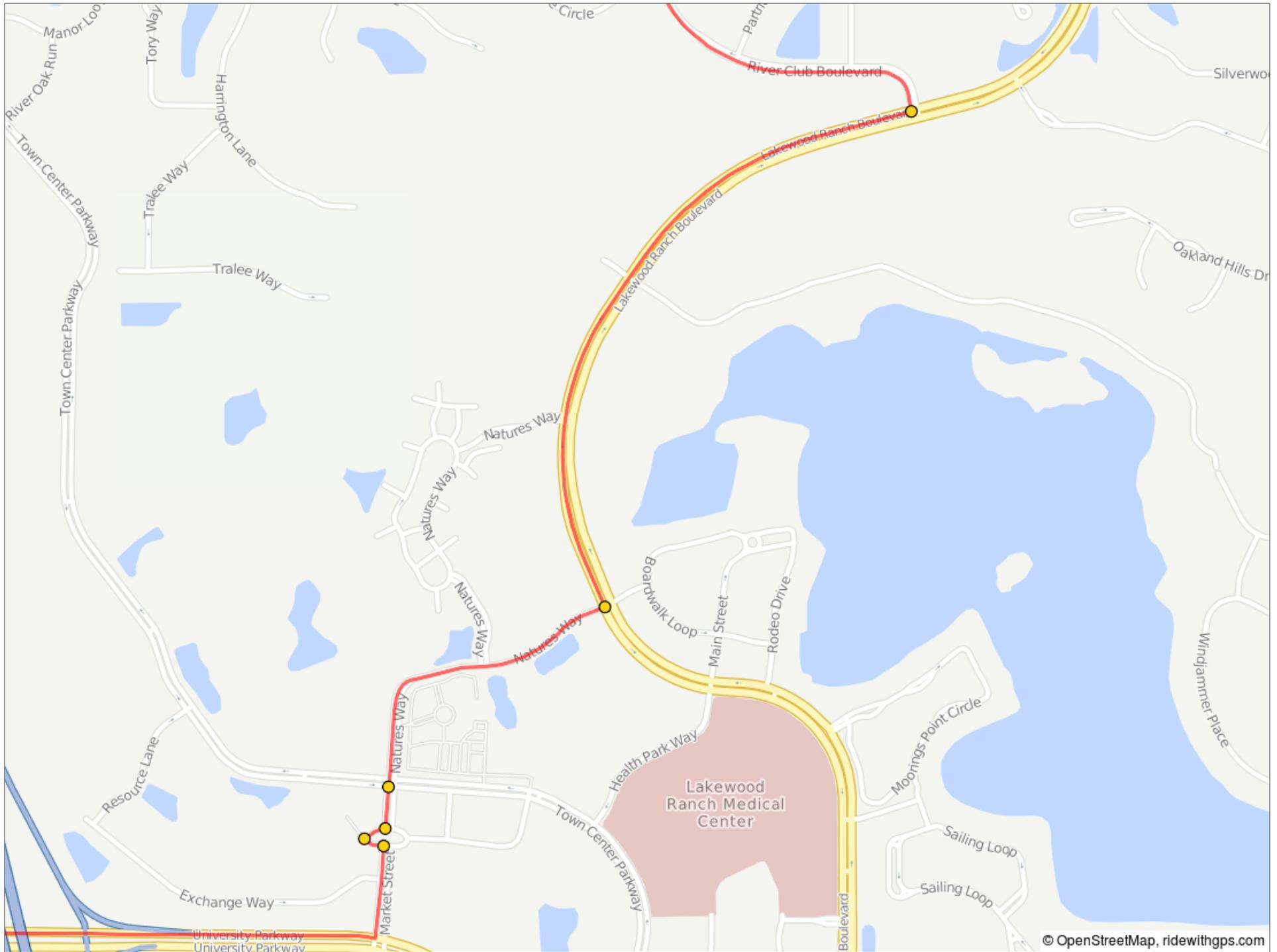
1.5	1.0	↑	0.4	Make a U-turn
1.9	0.4	↑	0.6	Make a U-turn
2.5	0.6	←	0.3	L onto Lakewood Ranch Blvd
2.7	0.3	→	0.4	R onto FL-70 W
3.2	0.4	←	2.6	L onto River Club Blvd

2.7 miles. +4/-5 feet



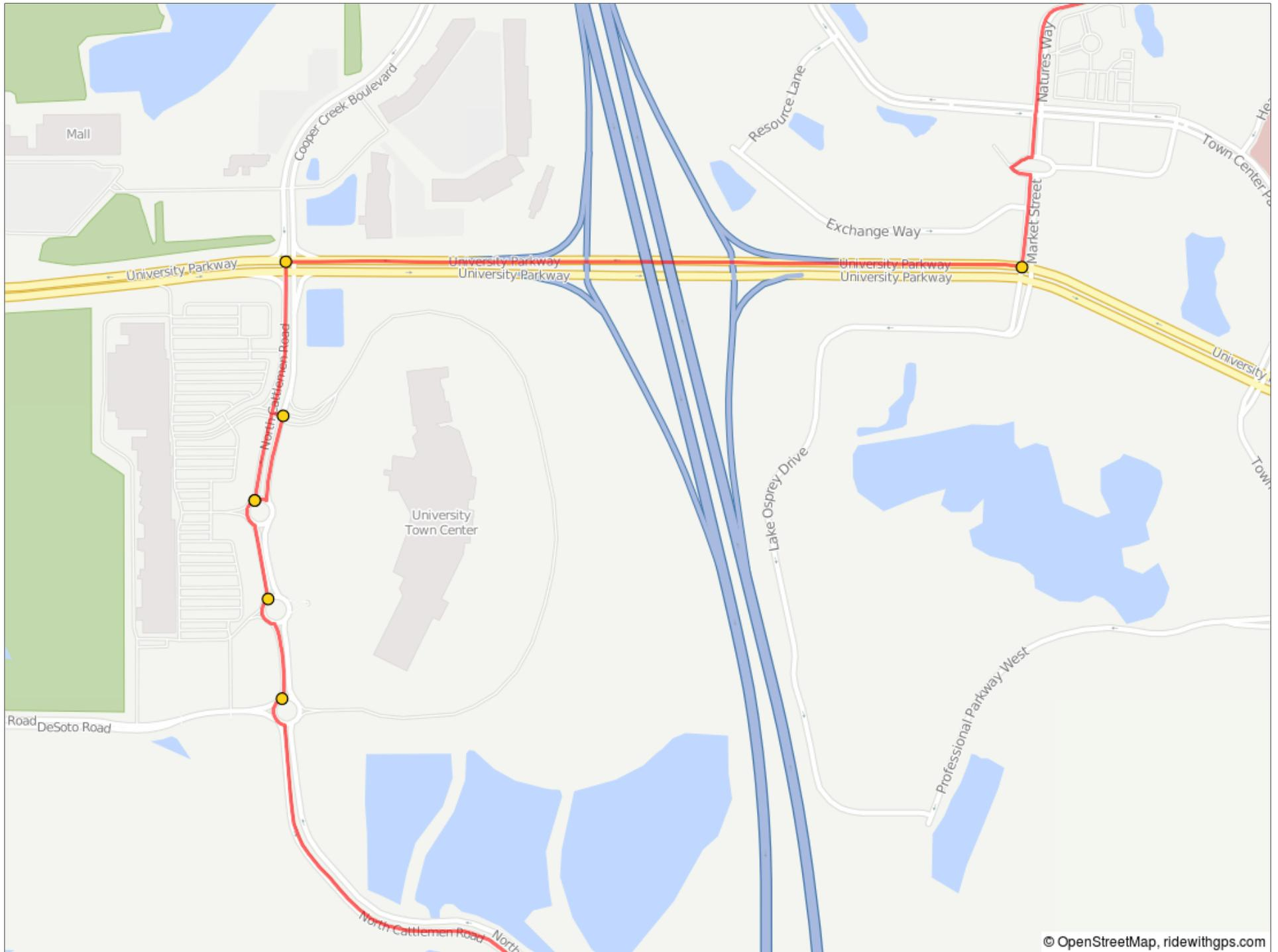
5.8	2.6	→	0.8	R onto Lakewood Ranch Blvd
6.6	0.8	→	0.4	R onto Natures Way
7.0	0.4	↑	0.0	Continue onto Market St
7.0	0.0	→	0.0	R to stay on Market St
7.0	0.0	←	0.0	L to stay on Market St
7.1	0.0	→	0.1	R to stay on Market St

3.9 miles. +8/-2 feet



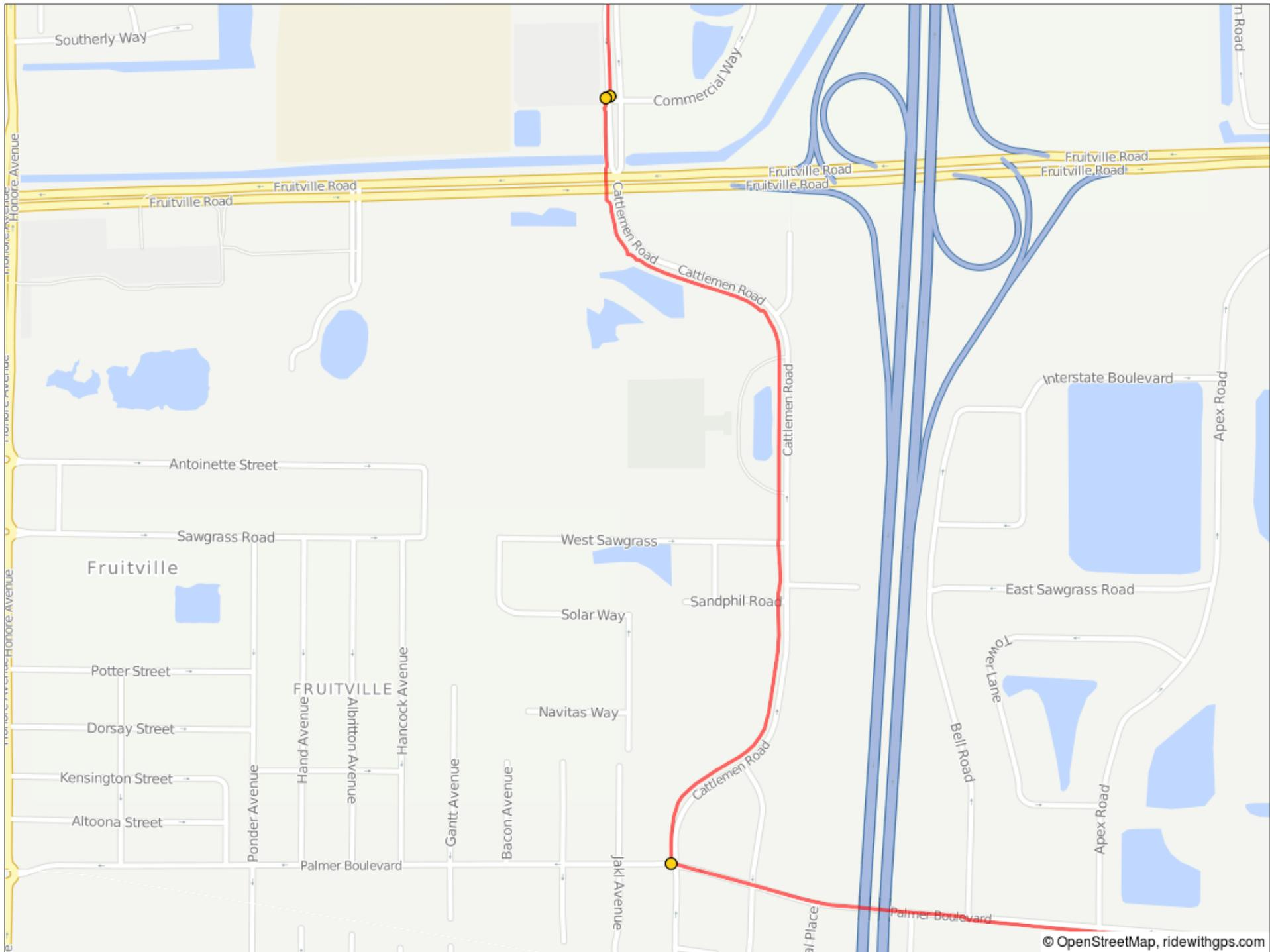
7.2	0.1	→	0.8	R onto University Pkwy
8.0	0.8	←	0.3	L onto N Cattlemen Rd
8.3	0.3	↑	0.1	At the traffic circle, 1st exit and stay on N Cattlemen Rd
8.4	0.1	↑	0.1	Make a U-turn at University Town Center Dr
8.5	0.1	↑	0.1	At the traffic circle, continue straight to stay on N Cattlemen Rd
8.6	0.1	↑	0.1	At the traffic circle, continue straight to stay on N Cattlemen Rd
8.8	0.1	↑	3.4	At the traffic circle, continue straight to stay on N Cattlemen Rd

1.7 miles. +4/-7 feet



12.2	3.4	→	0.0	R
12.2	0.0	←	1.0	L
13.2	1.0	←	3.7	L onto Palmer Blvd

4.4 miles. +7/-4 feet

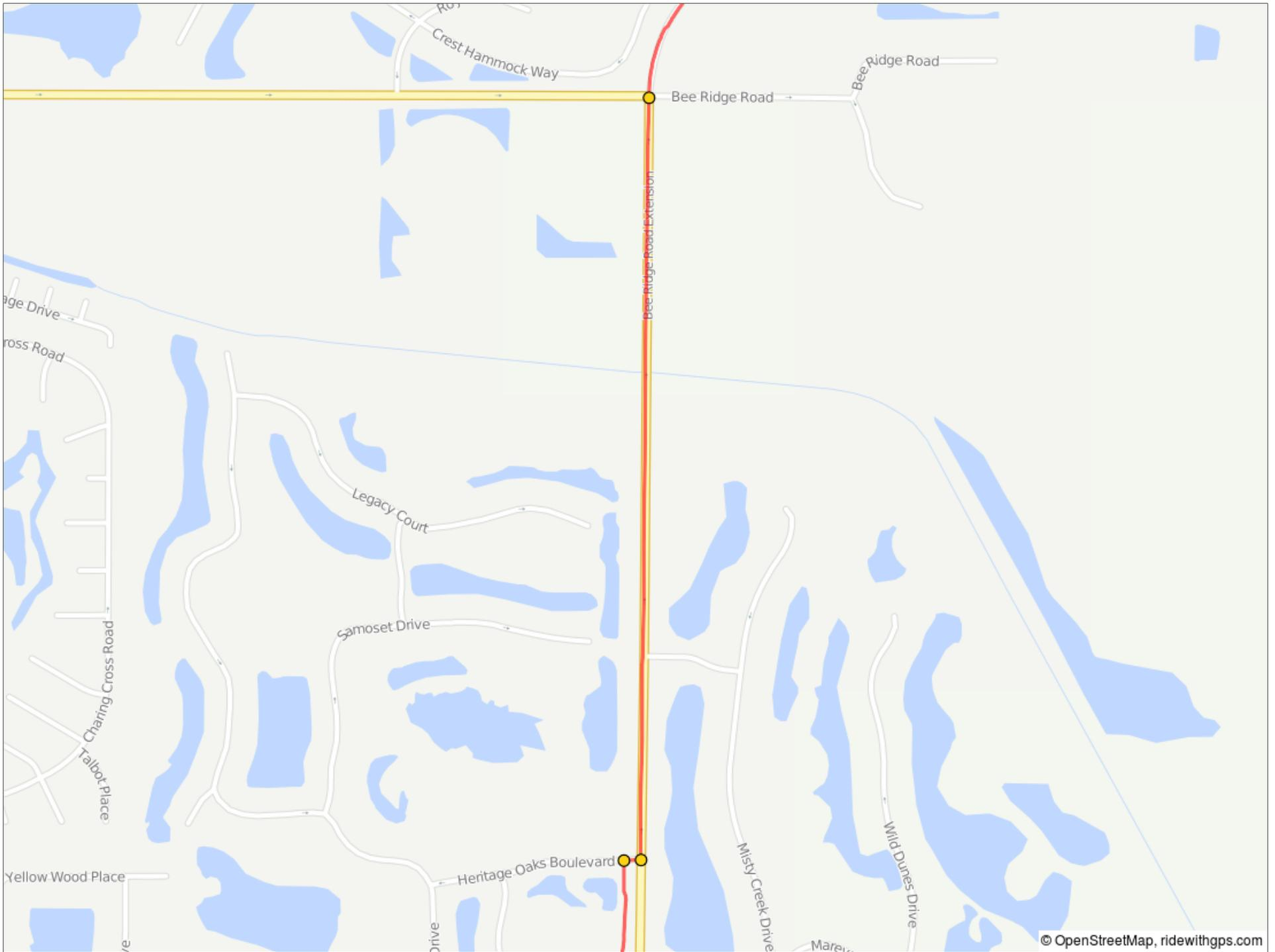


17.0	3.7	→	0.0	R onto Harvest Dr
17.0	0.0	←	0.5	L to stay on Harvest Dr
17.5	0.5	←	0.0	L onto Barton Farms Blvd
17.5	0.0	→	0.6	R onto Iona Rd

4.3 miles. +0/-0 feet

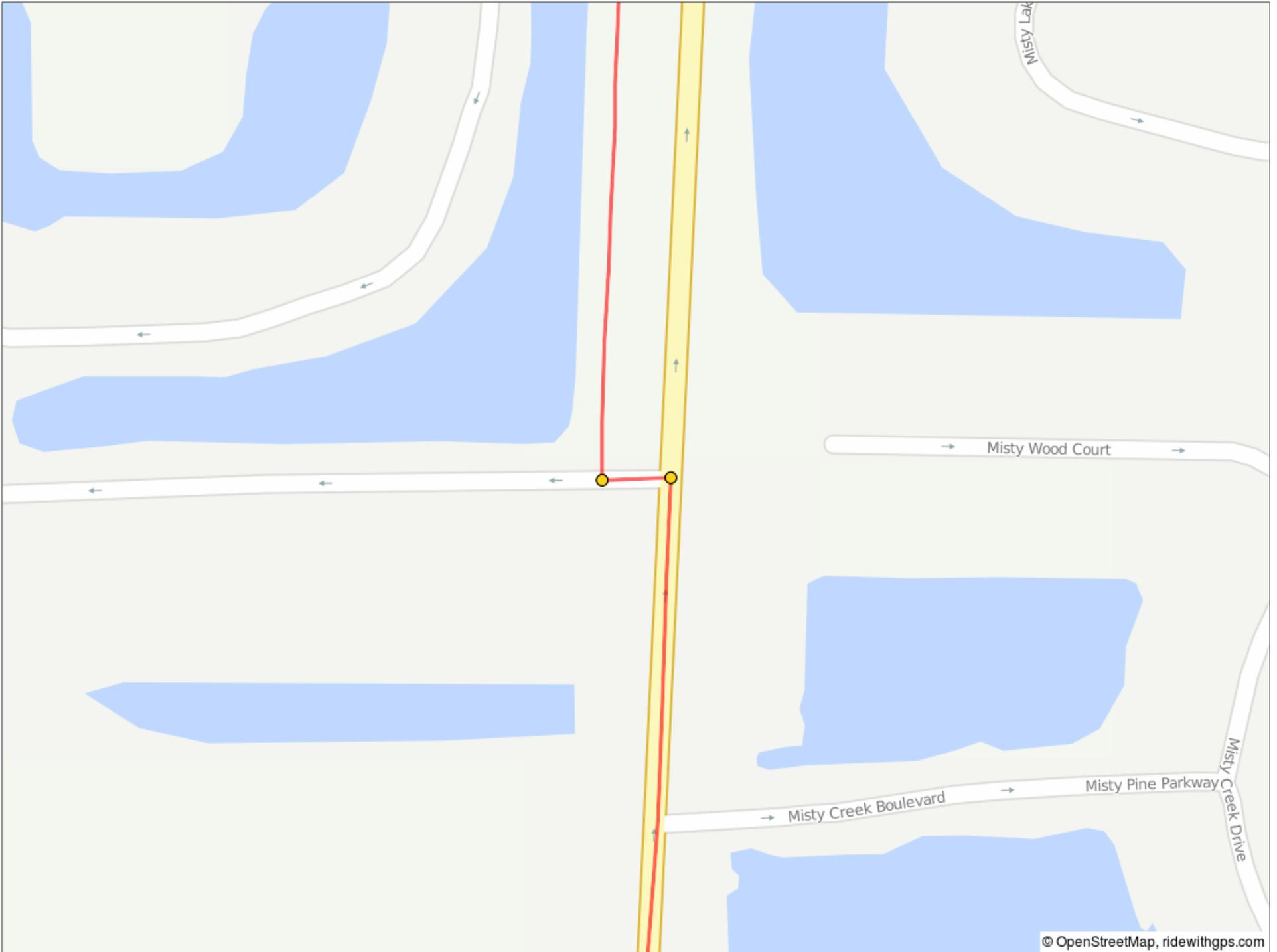
18.1	0.6	↑	0.9	Continue onto Bee Ridge Rd Ext
19.0	0.9	→	0.0	R onto Heritage Oaks Blvd
19.0	0.0	←	0.8	L

1.5 miles. +6/-2 feet



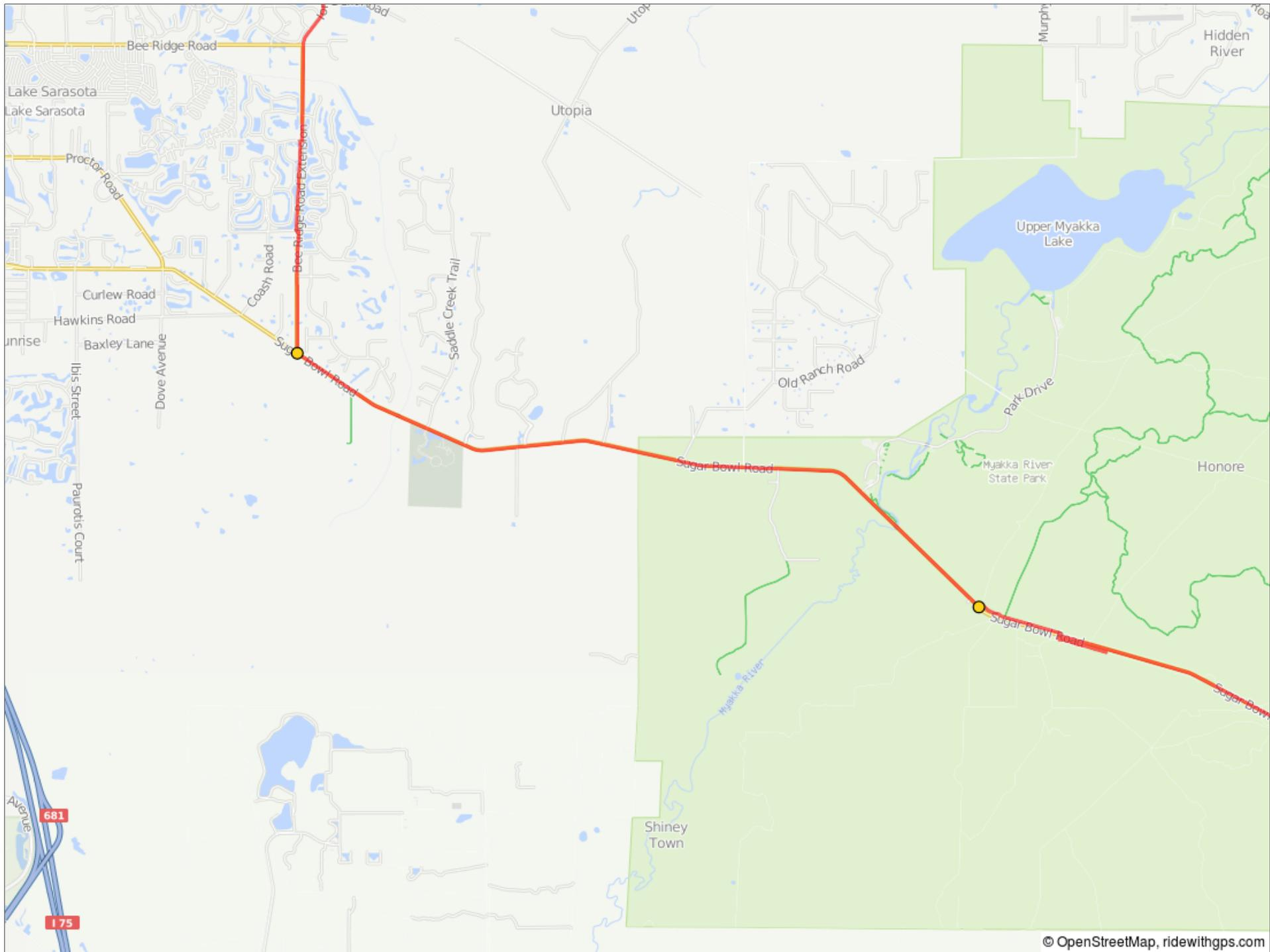
19.9	0.8	←	0.0	L onto Landmark Ln
19.9	0.0	→	1.1	R onto Bee Ridge Rd Ext

0.8 miles. +0/-0 feet



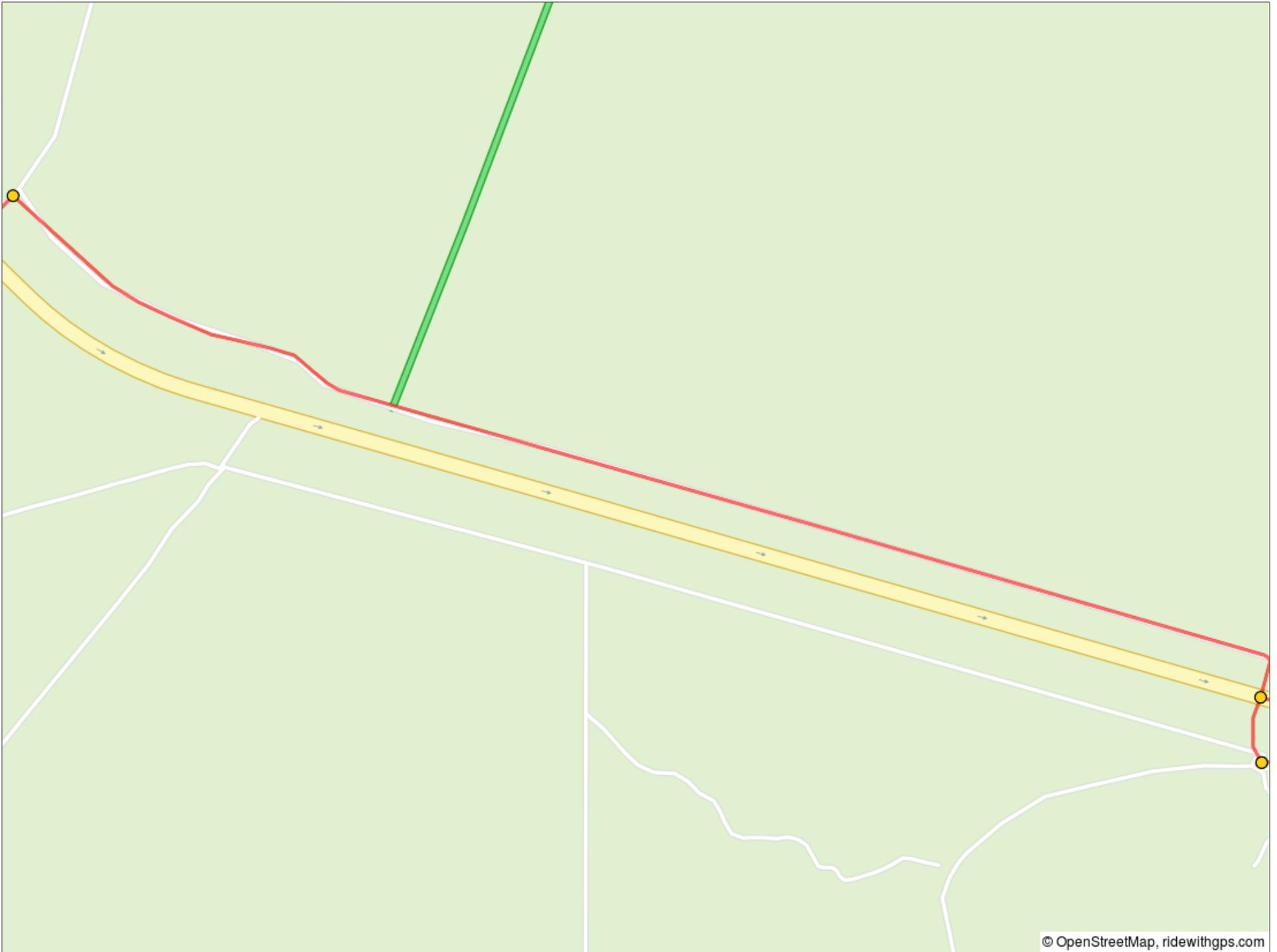
21.0	1.1	←	7.0	L onto FL-72 E
28.0	7.0	←	0.0	L onto Myakka State Park Rd

8.1 miles. +33/-40 feet



28.1	0.0	→	0.8	R
28.9	0.8	←	0.9	L
29.8	0.9	→	0.0	R toward FL-72 E
29.8	0.0	→	25.7	R onto FL-72 E

1.8 miles. +10/-5 feet



55.6	25.7	←	0.3	L onto FL-70 W
55.8	0.3	→	0.0	R onto Co Rd 661
55.8	0.0	→	0.0	Slight R onto Braedonton Rd
55.9	0.0	→	0.0	R onto Co Rd 661
55.9	0.0	🚩	0.0	End of route

26.1 miles. +6/-0 feet

